Appendix D

Station Designs

(Berryessa Extension Project and Silicon Valley Rapid Transit Project Alternatives)

Appendix D

INDEX OF DRAWINGS

FIG NO.	TITLE	FIG NO.	TITLE	
BEP an	d SVRTP Alternatives	SVRTP Alternative Only		
D-1	Milpitas Station Area Footprint Parcels for Environmental Study Conceptual Site Plan	D-9	Alum Rock Station Area Footprint Parcels for Environmental Study Conceptual Site Plan	
D-2	Milpitas Station West Bus Transit Center	D-10	Alum Rock Station Conceptual Site Plan	
D-3	Option Conceptual Site Plan Milpitas Station East Bus Transit Center	D-11	Alum Rock Station Conceptual Longitudinal Section A-A Looking West	
D-4	Option Conceptual Site Plan Milpitas Station West Bus Transit Center Option Conceptual Transverse Section	D-12	Downtown San Jose Station Area Footprint for Environmental Study Conceptual Site Plan	
D-5	A-A Looking North Milpitas Station East Bus Transit Center	D-13	Downtown San Jose Station Conceptual Site Plan	
	Option Conceptual Transverse Section A-A Looking North	D-14	Downtown San Jose Station Conceptual Longitudinal Section A-A Looking South	
D-6	Berryessa Station Area Footprint Parcels for Environmental Study Conceptual Site Plan	D-15	Diridon/Arena Station Area Footprint Parcels for Environmental Study Conceptual Site Plan	
D-7	Berryessa Station Conceptual Site Plan	D-16	Diridon/Arena Station Conceptual Site	
D-8	Berryessa Station Conceptual Transverse Section A-A Looking South		Plan	
		D-17	Diridon/Arena Station Conceptual Longitudinal Section A-A Looking South	
		D-18	Santa Clara Station Area Footprint Parcels for Environmental Study Conceptual Site Plan	
		D-19	Santa Clara Station Conceptual Site Plan	
		D-20	Santa Clara Station Conceptual Transverse Section A-A Looking North	

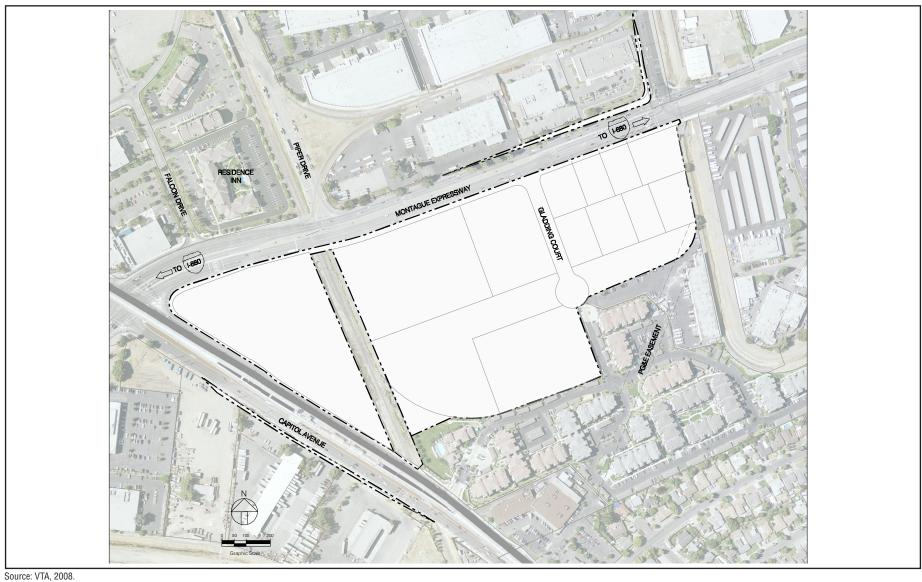


Figure D-1: Milpitas Station Area Footprint Parcels for Environmental Study Conceptual Site Plan **BEP** and **SVRTP** Alternatives

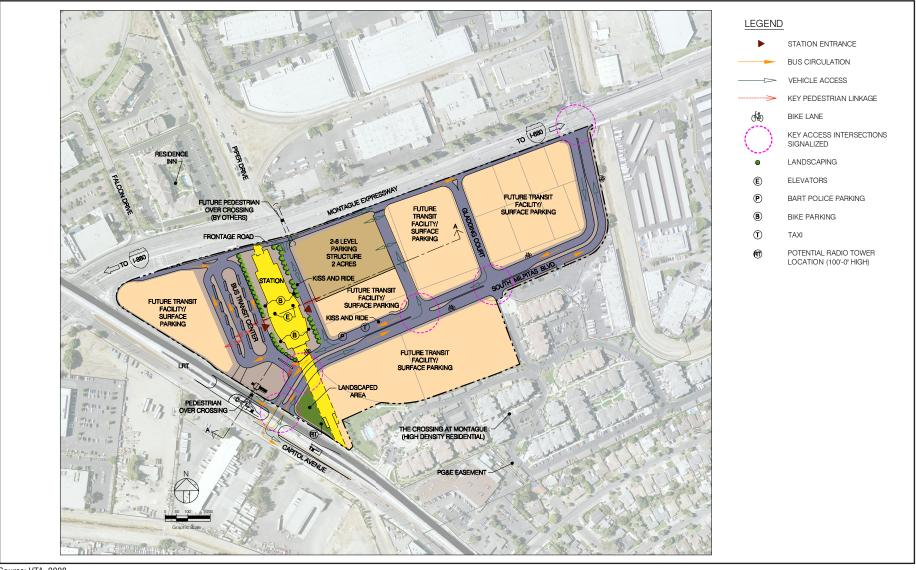


Figure D-2: Milpitas Station West Bus Transit Center Option Conceptual Site Plan BEP and SVRTP Alternatives

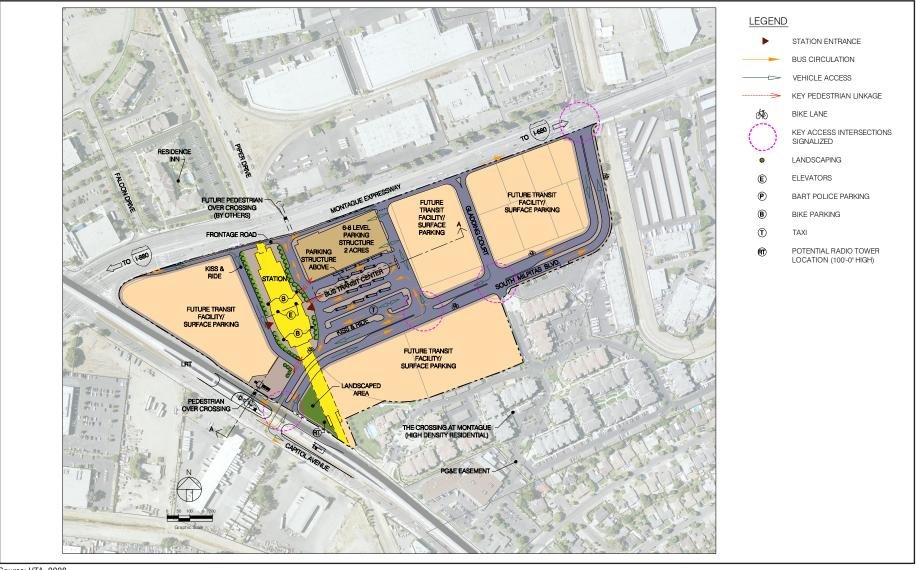


Figure D-3: Milpitas Station East Bus Transit Center Option Conceptual Site Plan BEP and SVRTP Alternatives




Figure D-4: Milpitas Station West Bus Transit Center Option Conceptual Transverse Section A-A Looking North **BEP and SVRTP Alternatives**



Figure D-5: Milpitas Station Bus East Transit Center Option Conceptual Transverse Section A-A Looking North BEP and SVRTP Alternatives

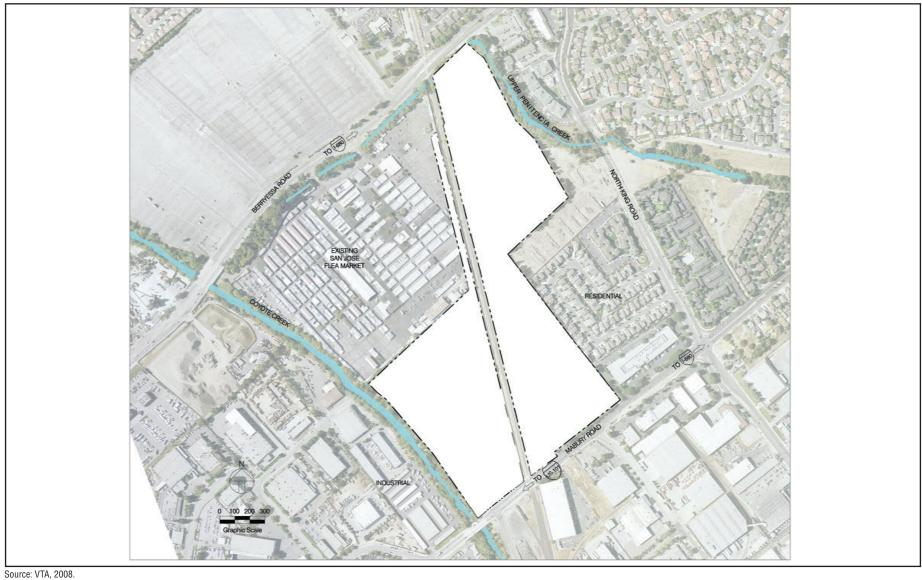


Figure D-6: Berryessa Station Area Footprint Parcels for Environmental Study Conceptual Site Plan **BEP and SVRTP Alternatives**

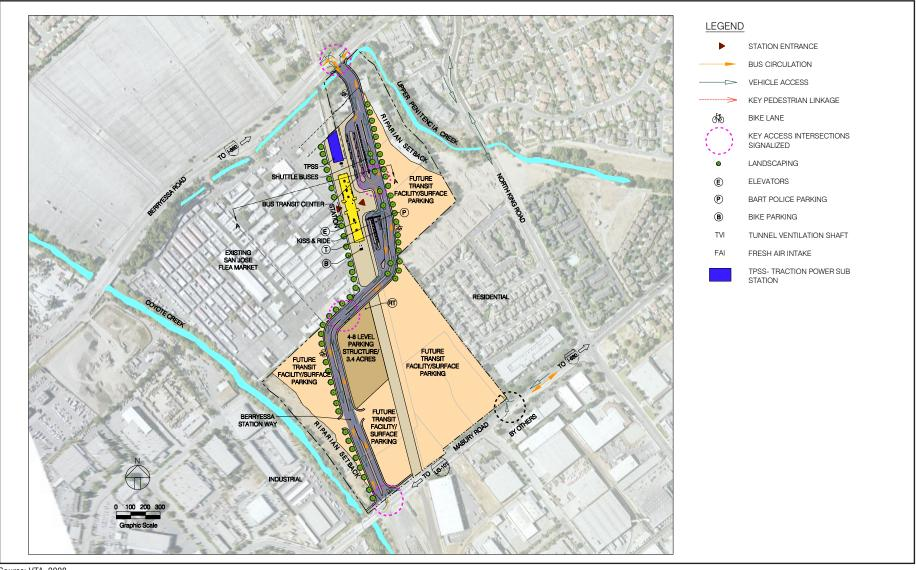


Figure D-7: Berryessa Station Conceptual Site Plan **BEP and SVRTP Alternatives**

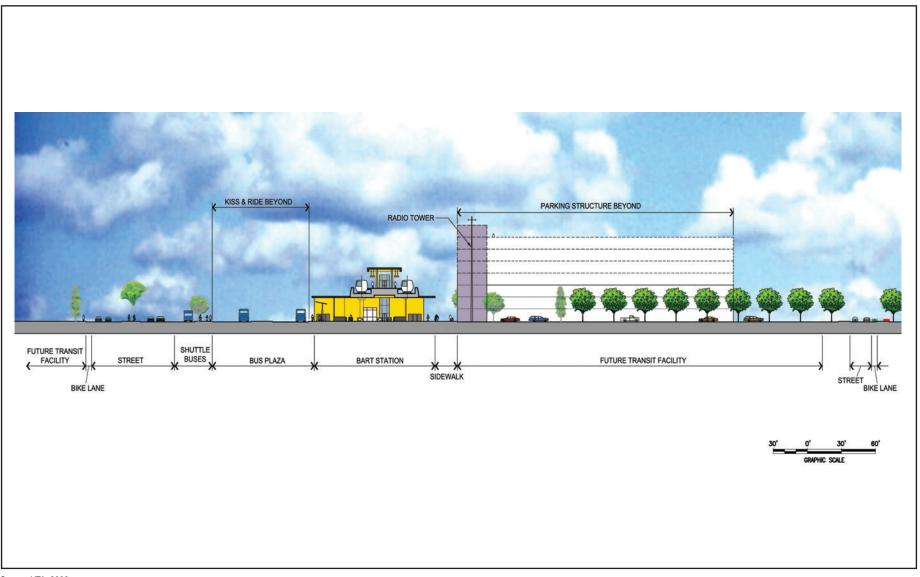


Figure D-8: Berryessa Station Conceptual Transverse Section A-A Looking South BEP and SVRTP Alternatives



Figure D-9: Alum Rock Station Area Footprint Parcels for Environmental Study Conceptual Site Plan **SVRTP Alternative Only**



Figure D-10: Alum Rock Station Conceptual Site Plan SVRTP Alternative Only

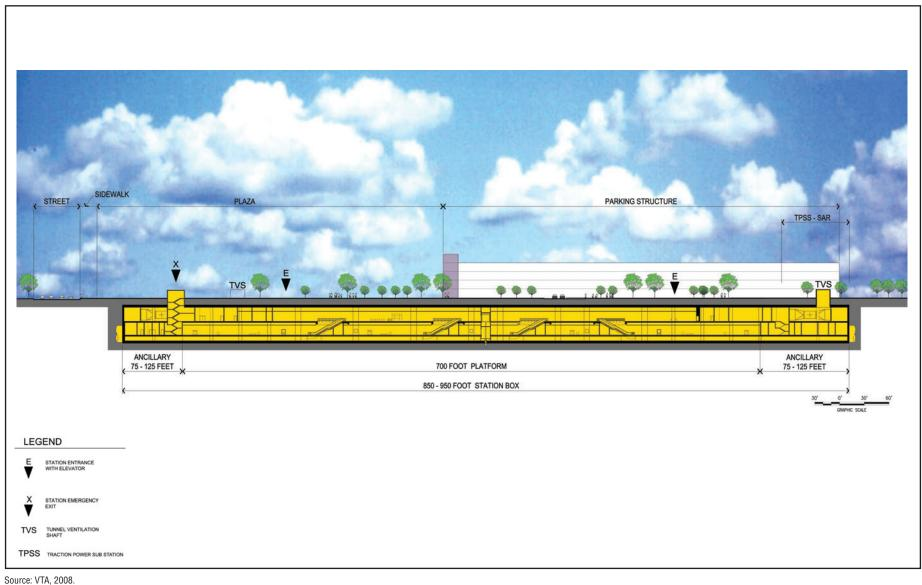


Figure D-11: Alum Rock Station Conceptual Longitudinal Section A-A Looking West **SVRTP Alternative Only**

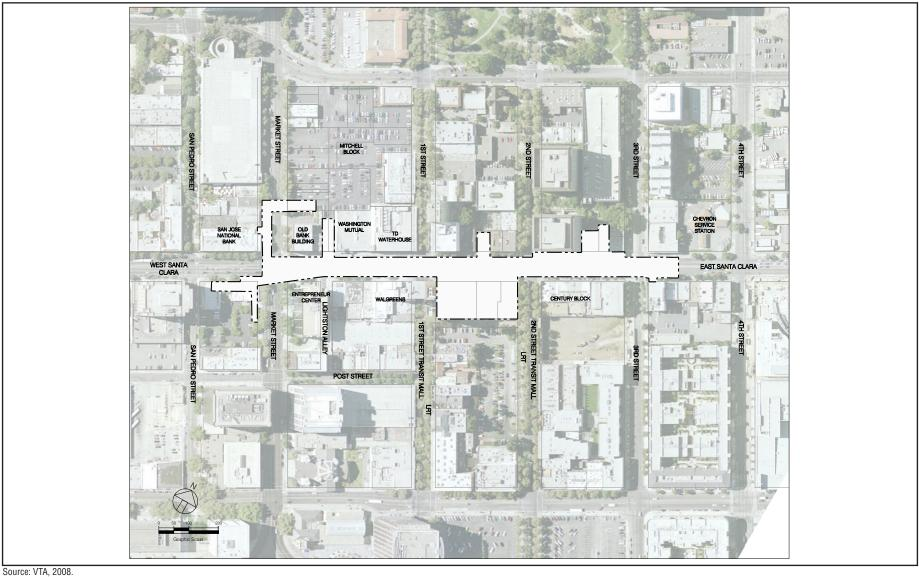


Figure D-12: Downtown San Jose Station Area Footprint for Environmental Study Conceptual Site Plan **SVRTP Alternative Only**

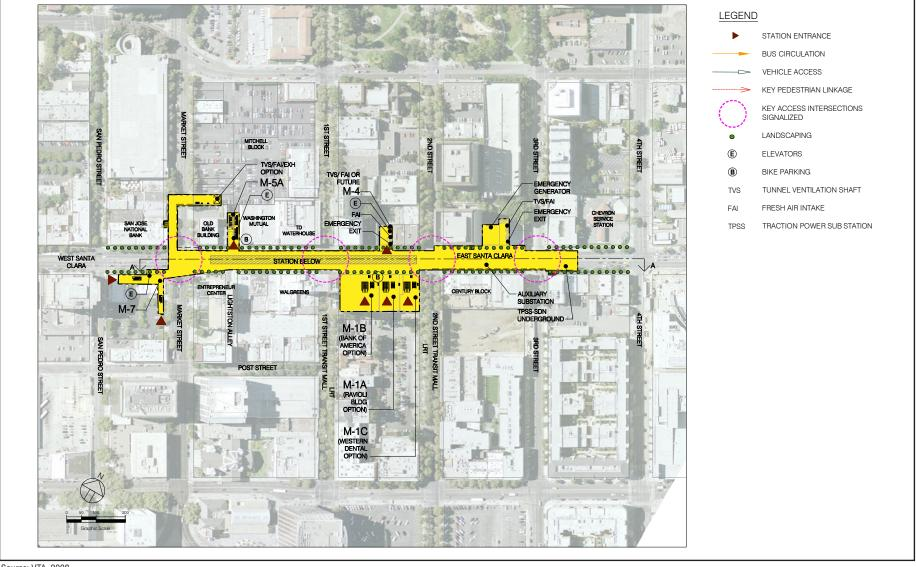


Figure D-13: Downtown San Jose Station Conceptual Site Plan **SVRTP Alternative Only**



Figure D-14: Downtown San Jose Station Conceptual Longitudinal Section A-A Looking South **SVRTP Alternative Only**

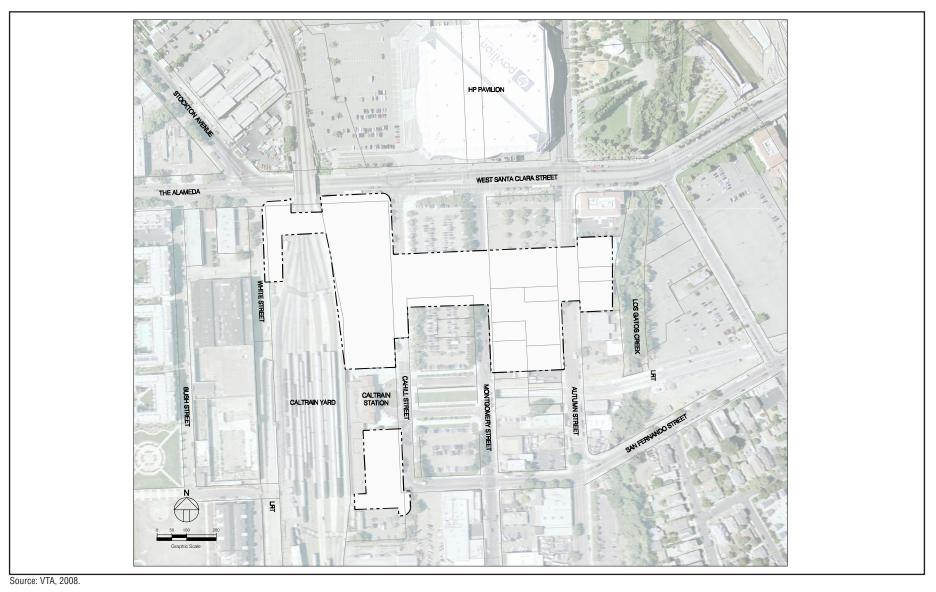


Figure D-15: Diridon/Arena Station Area Footprint Parcels for Environmental Study Conceptual Site Plan SVRTP Alternative Only

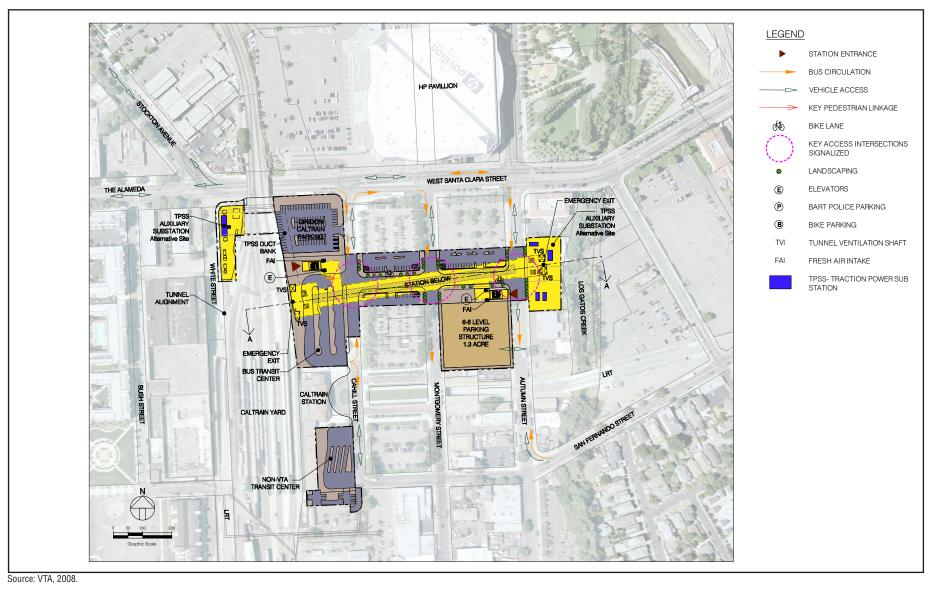


Figure D-16: Diridon/Arena Station Conceptual Site Plan SVRTP Alternative Only




Figure D-17: Diridon/Arena Station Conceptual Longitudinal Section A-A Looking South **SVRTP Alternative Only**

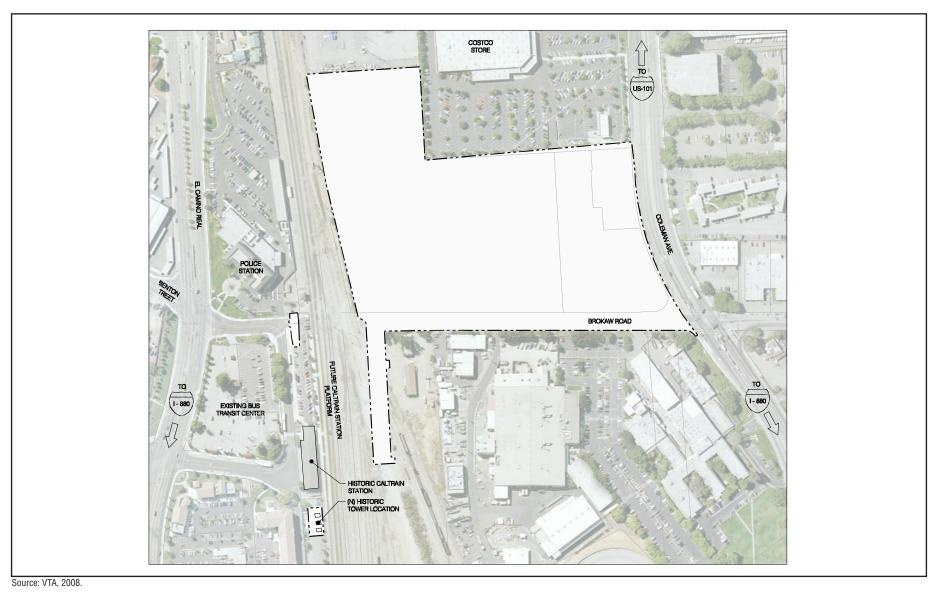


Figure D-18: Santa Clara Station Area Footprint Parcels for Environmental Study Conceptual Site Plan SVRTP Alternative Only

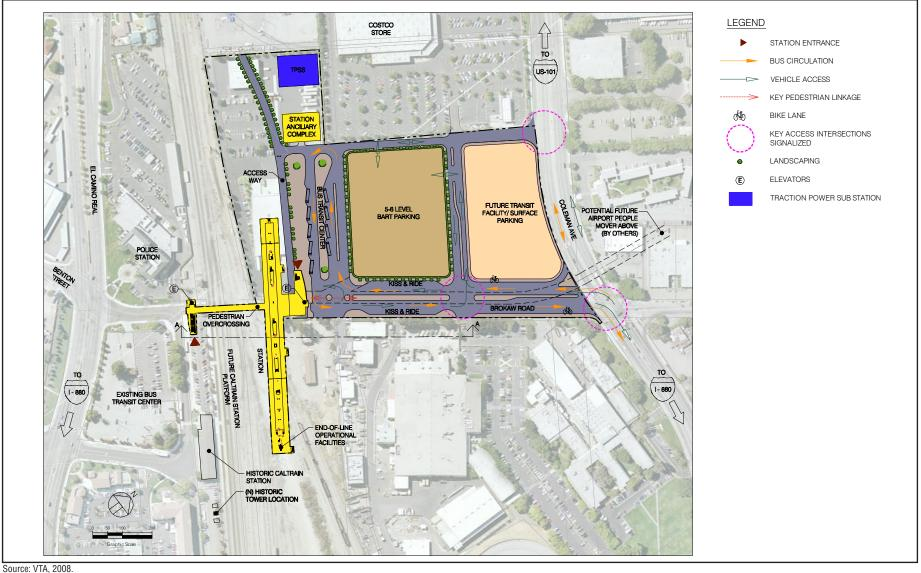


Figure D-19: Santa Clara Station Conceptual Site Plan **SVRTP Alternative Only**

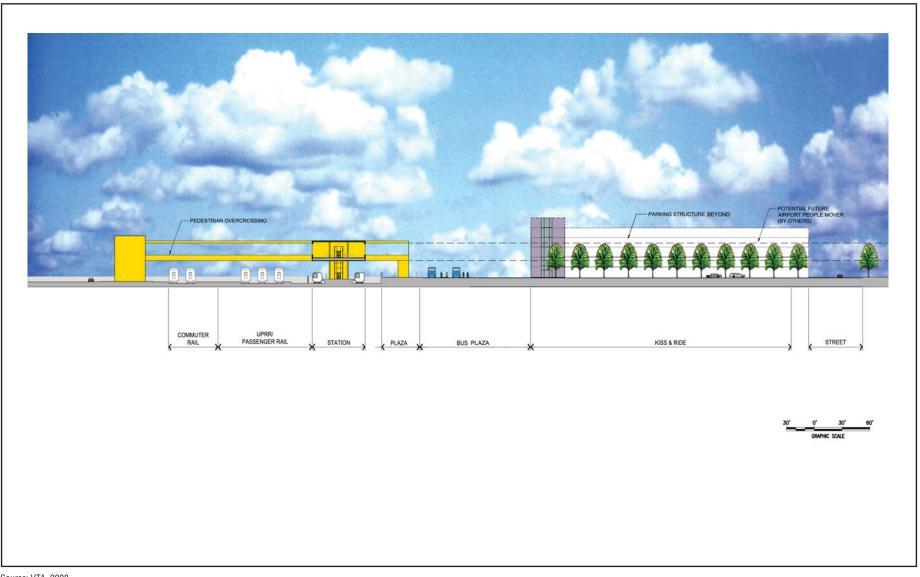


Figure D-20: Santa Clara Station Conceptual Transverse Section A-A Looking North **SVRTP Alternative Only**