VTA's BART Silicon Valley Phase II Extension Project

Alum Rock/28th Street Community Working Group

April 25, 2018



Solutions that move you

Agenda

- Follow-up Items & Work Plan
- Status Updates
- Phase II Update
- · Government Affairs Update
- New Member Process
- Construction Education and Outreach
- Transit Oriented Development Strategy & Access Planning Studies Update
- CWG Next Steps



Solutions that move you

Role of the CWG

- Be project liaisons
- Receive briefings on technical areas
- Receive project updates
- Build an understanding of the project
- Collaborate with VTA
- Contribute to the successful delivery of the project



Solutions that move you

3

Your Role as a CWG Member

- Attend CWG meetings
 - Bring your own binder (BYOB)
- Be honest
- Provide feedback
- Get informed
- Disseminate accurate information
- Act as conduits for information to community at large



Role of the CWG Team

CWG Team Member	Role
Eileen Goodwin	Facilitator
Karen Gauss	Primary Outreach Contact
Jill Gibson	Phase II Planning Manager
Erica Roecks	Technical Lead
Michael Brilliot	City of San Jose – Planning Liaison
Ahmad Qayoumi	City of San Jose – DOT Liaison



Solutions that move you 5

Upcoming Meetings

New CWG Dates

(http://www.vta.org/bart/upcomingmeetings)

- June 13, 2018 4:00-6:00 PM
- September 12, 2018 4:00-5:30 PM
- November 14, 2018 4:00-5:30 PM
- February 6, 2019 4:00-6:00 PM
- April 17, 2019 4:00-6:00 PM

VTA Board of Directors

(http://www.vta.org/get-involved/board-of-directors)

- May 3, 2018 5:30 PM
- June 7, 2018 5:30 PM



Follow-Up Items



Solutions that move you

Follow-Up Items

 The City of San Jose will update the TOD base map to reflect "Five Wounds Church" instead of "Five Wounds Elementary" for future presentations.



Status Updates

Jill Gibson, VTA



Status Updates

- Phase II Planning of Real Estate Acquisition
- Federal Involvement and Related Issues
- Construction Activities
- Station Naming



Questions?



Solutions that move you 11

Phase II Update

Jill Gibson, VTA



Solutions that move you

Recap of April 5, 2018 **VTA Board Meeting**



Solutions that move you 13

Current Environmental Timeline

Scoping MeetingsFebruary 12, 17, and 19, 2015
Draft SEIR Public ReviewDecember 28,2016 – March 6, 2017
Draft SEIR Public HearingsJanuary 25, 26, and 30, 2017
Responded to CommentsFebruary 2017 – February 2018
Final SEIR PublishedFebruary 21, 2018
VTA Board Certification of SEIRApril 5, 2018
FTA Record of DecisionJune 4, 2018



April 5, 2018 VTA Board Action

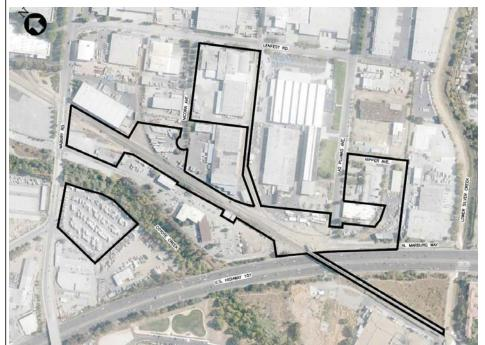
- 1. Certified that the Subsequent Environmental Impact Report (SEIR):
 - Meets the requirements of CEQA;
 - Represents the independent judgment of the Lead Agency; and
 - Reviewed and considered SEIR.
- 2. Adopted:
 - Findings;
 - Facts in Support of Findings; and
 - Statement of Overriding Considerations.
- 3. Adopted a Mitigation Monitoring and Reporting Program.
- 4. Adopted the Recommended Project Description and Approved the Phase II Extension Project that consists of the BART Extension with Transit-Oriented Joint Development



Solutions that move you

15

East Tunnel Portal Construction Staging Areas



- Connection to VTA's BART Silicon Valley Phase I Extension
- Space for staging of construction equipment and materials
- Space for excavated materials from tunnel



Solutions that move you 17

Alum Rock/28th Street Station



- Subway station
- Street-level entrances
- Systems facilities
- **BART Parking** (1,200 spaces)
- TOJD: office, retail, and residential land uses



4/25/18

13th and Santa Clara Street Ventilation Structure



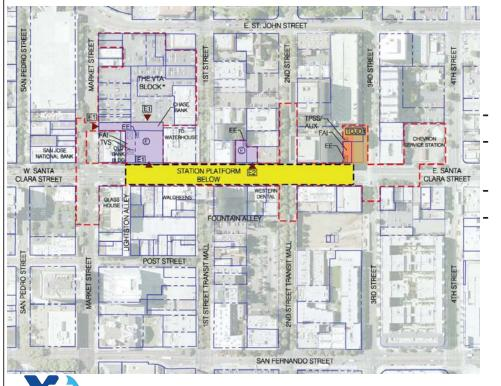
- Mid-Tunnel
 Ventilation Structure
- Emergency access for first responders
- TOJD: retail land uses



Solutions that move you

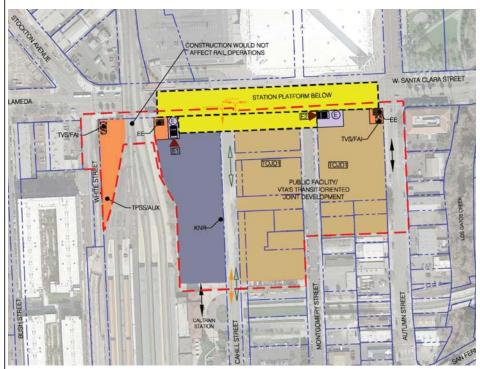
19

Downtown San Jose Station – West Option



- Subway station Street-level entrances
- Systems facilities
- TOJD: office and retail land uses

Diridon Station – North Option



- Subway station
- Street-level entrances
- Systems facilities
- Reconfigured VTA bus transit center
- TOJD: office and retail land uses



Solutions that move you

21

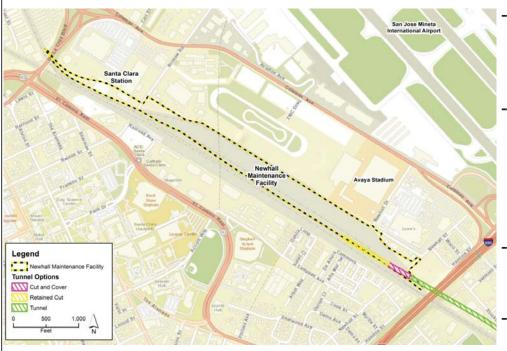
Stockton Avenue Vent Structure Options



- Mid-Tunnel Ventilation Structure
- Emergency access for first responders
- TOJD: retail land uses



Newhall Maintenance Facility



- Facilities for routine maintenance of rail cars
- Facilities for routine maintenance of non-revenue/ maintenance vehicles
- Capacity to store up to 200 rail cars
- West tunnel portal

Solutions that move you

Santa Clara Station



- At-grade station
- Below-grade concourse
- Systems facilities
- BART Parking (500 spaces)
- Enhanced underground pedestrian connection to Caltrain Station
- TOJD: office, retail, and residential land uses

Solutions that move you

Summary of Transit Oriented Joint Development (TOJD)

Location	Residential (dwelling units)	Retail (square feet)	Office (square feet)	Parking (spaces)
Alum Rock/28th Street Station	275	20,000	500,000	2,150
Santa Clara and 13 th Streets Ventilation Structure	N/A	13,000	N/A	N/A
Downtown San Jose Station – West Option	N/A	10,000	35,000	128
Diridon Station North Option	N/A	72,000	640,000	400
Stockton Avenue Ventilation Structure	N/A	15,000	N/A	N/A
Santa Clara Station	220	30,000	500,000	2,200

Source: VTA 2018. Table 2-3 in Final SEIS/SEIR.

Note: Densities and parking spaces are based on the General Plans and Specific

Plans of the Cities of San Jose and Santa Clara



Solutions that move you

25

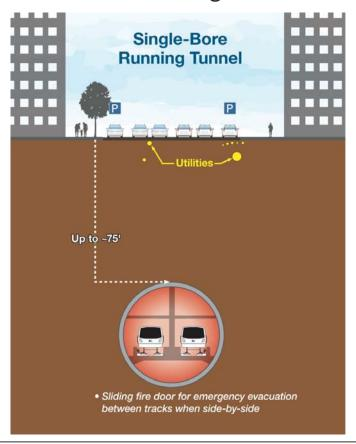
Alum Rock/28th Street TOJD in Context

- TOJD cleared in the SEIS/SEIR is intended to be consistent with the land uses, densities, and parking requirements from the City of San Jose's General Plan and Five Wounds Urban Village Plan
 - Parking requirements constrain the development densities
- Area will be used as a construction staging until 2025
- After construction the area will begin the entitlement process
- In partnership with the CSJ, the TOD Strategy Study will recommend implementable policies to promote sustainable transit oriented development



VTA will continue to work with the cities and communities to integrate TOJD and station designs to maximize ridership.

Single-Bore Tunnel Concept





27

Mitigation Monitoring and Reporting Program (MMRP)

What it is:

 Consolidated list of all mitigation measures in the environmental document

What it will do:

 Will ensure all promises made in the environmental document will be carried forward through construction

When it will be implemented:

Prior to, during, and after construction



4/25/18

Representative Mitigations During Construction

Noise Mitigation

- Installation of temporary noise barriers
- Noise monitoring during construction

Vibration Mitigation

- Pre-/Post-Construction Building Surveys
- Vibration monitoring during construction

Parking Mitigation (NEPA only)

Replacement Parking at Diridon Station during construction

Cultural Resources Mitigation

Measures to protect both archaeological and historic architectural resources



Solutions that move you 29

Construction Outreach Management Program

Construction Education and Outreach Plan (CEOP)

to foster communication during construction between VTA, various municipalities, and the public

Construction Transportation Management Plan (CTMP)

to coordinate location-specific circulation and access within and around the construction areas for all modes

Emergency Services Coordination Plan (ESCP)

to minimize impact to local emergency service routes and response times due to construction activities

...to be incorporated into all plans and specifications of all contracts through which Phase II will be implemented.



Questions?



Solutions that move you

31

FTA's Expedited Project Delivery Pilot Program



16



Expedited Project Delivery (EPD) Pilot Program

- FTA pilot within Capital Investment Grant (CIG) Program
- · Criteria and procedures not established
- Limited submittal, potentially including:
 - Scope, Schedule, Budget/Cost estimate
 - Project Justification Criteria and Metrics/Response
 - Financial Plan with local commitment
 - Private-Public-Partnership (P3) Plans (TOD at station locations)
 - Procurement Plan
 - Expedited Technical Capacity Review submittal of Project Management Plan (PMP) and Safety and Security Management Plan (SSMP) only



Solutions that move you

33



Expedited Project Delivery (EPD) Pilot Program

- A lot of interest in this program by the administration
- Reduces Full Funding Grant Agreement date by approximately 1-year
- Federal share is capped at 25 percent
- If EPD is pursued, VTA's CIG/New Starts process suspended with no prejudice to re-enter CIG later if EPD does not work out



4/25/18

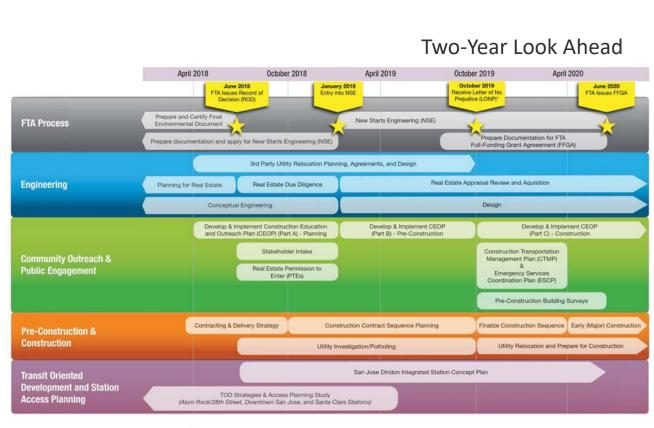
Questions?



Solutions that move you 35

2-Year Look Ahead







Legend:



*Schedule subject to updates

Solutions that move you 37

FTA Process

April - December 2018

- Certify Final Environmental Document (VTA Board Certified Document on 4/5/18)
- Prepare documentation and apply for New Starts Engineering (NSE)

Engineering

April - December 2018

- Planning for Real Estate & Real Estate Due Diligence
- **Continue Conceptual Engineering**
- Procure General Engineering Contractor (GEC)
- **Develop Master Cooperative Agreements with City partners**
- Begin 3rd Party Utility Relocation Planning & Agreements



19

Community Outreach & Public Engagement

April – December 2018

- Develop & Implement CEOP (Part A) Planning
- Stakeholder Intake
- Real Estate Permission to Enters (PTEs)

Pre-Construction & Construction

April – December 2018

- **Develop Contracting & Deliver Strategy**
- **Begin Construction Contract Sequence Planning**
- Begin Utility Investigation/Potholing

TOD & Station Access Planning

April - December 2018

- **TOD Strategies & Access Planning Study**
- San Jose Diridon Integrated Station Concept Plan



Solutions that move you 39

Questions?



Government Affairs Update

Aaron Quigley, VTA



Regional Measure 3 (RM 3)

What is it?

- A potential \$3 toll increase on the region's seven state-owned bridges
- Phased in by 2025
- Supports defined significant highway and transit projects
- Majority vote required in all nine Bay Area counties on June 5, 2018

Impact on BART Phase II

Generates \$4.45 billion and diversifies the funding plan for BART Phase II and projects that connect to it:

- BART Silicon Valley Extension Phase II: \$375 million
- Expansion of the San José Diridon Station Complex: \$100 million
- Eastridge to BART Regional Connector: \$130 million



Proposition 69

What is it?

- The Transportation Taxes and Fees Lockbox & Appropriations Limit Exemption Amendment
- Will appear on the June 2018 ballot
- Constitutionally protects revenues under SB 1 Road Repair and Accountability Act of 2017

Impact

- Revenue from the diesel sales tax would fund transit and rail projects
- Transportation Improvement Fee (TIF) would be dedicated to roads and transit projects
- TIF provides:
 - \$245 million annually to the Transit and Intercity Rail Capital Program (TIRCP)
 - Potential source for \$730 million BART Phase II grant



Solutions that move you 43

Questions?



4/25/18

New Member Process

Eileen Goodwin, Facilitator



CWG New Member Onboarding

June

FTA Record of Decision

Summer

New member orientation

September

New members join CWG



23

CWG Nominee Criteria

- 1. No more than one seat per organization across all CWGs.
- 2. Nominee must live or work within ½ mile from the alignment/Represent a group or organization focused specifically on issues within the ½ mile
- 3. Nominee must not be an elected official or working directly for an elected official representing San Jose, Santa Clara or Santa Clara County
- 4. Nominee must not have conflict of interests in relation to the project in the following categories:
 - a. Property
 - b. VTA current or potential vendors/consultants/contractors



Solutions that move you

47

Construction Education and Outreach Plan

Gretchen Baisa, VTA



How does VTA plan on minimizing construction impacts?

Construction Outreach Management Program (COMP)

Construction Education and Outreach Plan (CEOP)

to foster communication during construction between VTA, various municipalities, and the public

Construction Transportation Management Plan (CTMP)

to coordinate location-specific circulation and access within and around the construction areas for all modes

Emergency Services Coordination Plan (ESCP)

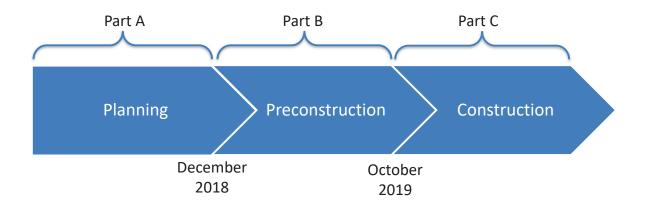
to minimize impact to local emergency service routes and response times due to construction activities

Will be incorporated into all plans and specifications of all contracts through which Phase II will be implemented



Solutions that move you 49

Construction Education and Outreach Plan Timeline





4/25/18

CWG Role: Inform on the five CEOP focus areas General Outreach Business Resources Stakeholder Placemaking Engagement On the Solutions that move you 51

CEOP Elements



Educate general audiences and communities located along the Phase II alignment to raise visibility of the commitment made to deliver the next six-miles of VTA's BART Silicon Valley.

Identify individual stakeholders most impacted by the project area to begin early engagement for the real estate acquisition process, stakeholder intake; nurture relationships





CEOP Elements

Business Resources

- Business Resource Task Force
- Marketing Campaigns
- Business to Business Mentorship
- Technical Resources
- Small Business Loans
- Partnerships with Institutions and Organizations



Solutions that move you 53

CEOP Elements

On the Radar

Tracking Non-VTA projects

- Not an official part of the CEOP
- Communications/Messaging
 - Signage
 - Community outreach and education work

Events, public art, space activation

Placemaking

- · Provide exposure to impacted businesses and increase positive public sentiment around construction.
- Involve city and private sector partners.
- Garner positive press coverage for project.



How will the Community Working Groups Engage?

...by providing high-level feedback on these parts of the CEOP in 2018:

April: General Outreach + Stakeholder Engagement: Part A

June: Saturation Campaign Vetting (Post-ROD) September: Business Resource Plan: Part A/B

November: General Outreach + Stakeholder Engagement: Part B



Solutions that move you 55

CWG Input:

General Outreach

CEOP Part A

Highlights:

February - Ongoing: Publicize major milestones: Record of Decision, Environmental Clearance, Groundbreaking, etc.

April – Ongoing: General Information Collateral: Station

Areas, Benefits, Real Estate Processes

April – Ongoing: Establish regular communications schedule: quarterly newsletters, monthly e-blast newsletters;

monthly video updates

July - August: Establish Field Office Downtown October - Ongoing: Signage and Wayfinding



Highlights:

April - Ongoing: Stakeholder Intake Process

June - Ongoing: "Road Show" - back out into the

community to update on project timeline, delivery schedule

June - Ongoing: Initiate BART Brown Bag Lunches: June,

August, September, October

June - Ongoing: Regular Downtown Office Hours at VTA

Customer Service Center



Solutions that move you

Stakeholder Intake Launched **April 2018:**

- · Early cultivation of stakeholders along the alignment.
- · Elements include outreach via traditional mail, social media, and door to door outreach over 2018.
- · Stakeholders will begin to receive general project news and information via e-newsletter in addition.
- Future construction outreach communications established via early outreach.

Business Intake Launches September 2018:

• Business surveys to include:

Hours of operation Loading zones Customer traffic **Parking** Trash pickup

www.vta.org/phase2info

VTA's BART Silicon Valley Phase II is Coming!

Help us be a good neighbor...and keep you informed! Sign up for upcoming news, notifications, and project information in general. www.vta.org/phase2info

VTA's Community Engagement Team (408) 321-7575 | vtabart@vta.org | TTY (408) 321-2330 | vta.org/bart





29

Questions?



Solutions that move you

59

Transit Oriented Development (TOD) Strategy & Access Planning Studies Update

Dennis Kearney, VTA



Solutions that move you

TOD Corridor Strategies and Access Planning

Land Use (TOD) Strategy

- Framework to guide future development
- Detailed implementation plan to catalyze
 TOD

Access Planning

- Multimodal access planning around stations
- Designed to meet needs of future TOD

Downtown San
Jose Station

Diridon Station
(Separate Effort)

Santa Clara

Alum Rock/28th

Kick-off: January 2018

Estimated Completion: Spring 2019



Solutions that move you

Station

61

Planning Areas Along BART Phase II Alignment BERYESSA/NORTH SAN JOSE STATION Morita STATION SANTA CLARA STATION NORTH OPTION ONLY TO SEAT ONL TO SEAT ONLY TO SEAT ONLY TO SEAT ONLY TO SEAT ONLY TO SEAT

TOD Corridor Strategies and Access Planning Study

What Makes the TOD/Access Study Different?

- Building Upon Existing Land Use Plans and Policies
 - Station Area Plans
 - Urban Village (UV) and Priority Development Area (PDA) Plans
 - City General and Specific Plans
- Develop a Strategy for Implementation and Provide a Roadmap for "How to Get There"
 - Develop specific recommendations to enhance access to the stations and TODs
 - Develop feasible and implementable land use strategies and financing tools



Solutions that move you 63

CWG Engagement with TOD/Access Study

Role of CWGs and the TOD/Access Study:

- Participate in TOD/Access Study workshops
- Provide input on approach/elements for upcoming tasks and technical work via the workshops
- Represent public interests via your networks
- Encourage public engagement



Study Timeline and Work Plan Elements

Background **Conditions**

Jan.-May

- Define Study Area Boundaries
- Identify Existing Opportunity Sites
- Evaluate Existing Parking Supply & Demand
- Identify Existing Affordable Housing
- GIS Mapping of Existing and Planned Networks

We Are Here

Corridor Opportunities & Constraints

Mar.-Sept.

- Determine Growth Projections for Study Area
- Determine Development Capacity
- Identify TOD Potential and Barriers to TOD
- Identify Potential for Land Use & Zoning Modifications
- Gaps in Access Network; Transportation Capacity Constraints

Implementation Strategies & Tools

Oct.-Mar. 2019

- Strategies for Creating a Market for TOD
- TOD Guidelines for public & private space improvements
- Funding and Implementation Strategies
- Visual Renderings with TOD Opportunities/Options



Solutions that move you

Background Conditions: Access

- Assess Existing and Planned Transportation Networks
- **Develop Station Maps:**
 - Bicycle
 - Pedestrian
 - Bus and rail
 - Roadway
- Parking Supply and Utilization Analysis
- Review of Forecasted Ridership & Station Area Activity













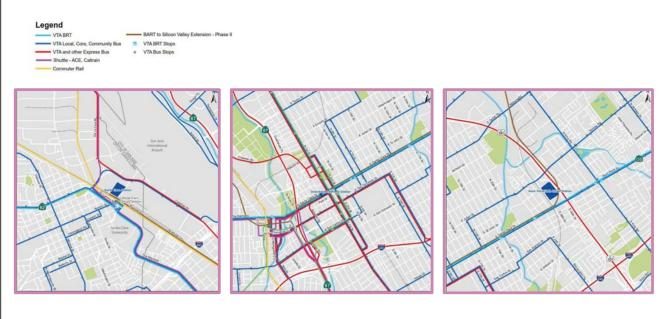
EXISTING & PLANNED BICYCLE NETWORK





Solutions that move you

EXISTING TRANSIT NETWORK






34

Background Conditions: Land Use (TOD)

TOD-Related Work

- Review of Previous Efforts:
 - Urban Village/Community Plans
 - General Plans
 - Specific Plans
- Review Best Practice Parking Policies for TOD
- Review Affordable Housing Supply and Relevant City Policies
- Identify Existing TOD Opportunity Sites
- Analyze Existing Infrastructure and Systems Capacity

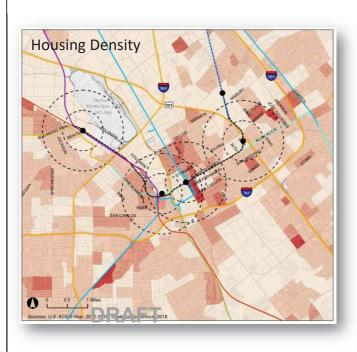


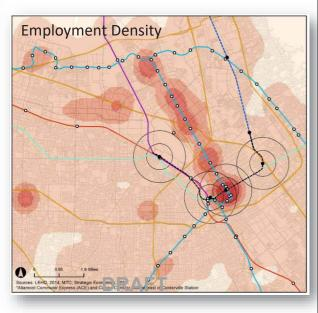
Solutions that move you

69



Development Density







4/25/18

TOD Opportunity Sites





Solutions that move you

TOD/Access Study

71

_

Topics for June CWG



- Corridor Opportunities and Constraints
 - Evaluation of Trends and Future Market Potential

Next Steps:

- Station Access Requirements
- Affordable Housing
- Development of Growth Projections
- Development Capacity at Opportunity Sites





Future Workshops


- September TOD Opportunities and Constraints
- November TOD Strategies and Guidelines
- April 2019 Final Report, Next Steps



Solutions that move you

70

Up Next:



- Stretch Break/Room Reset 10 min.
- Perkins + Will Team Presentation 15 min.
- Hands-On TOD/Access Study Workshop 20 min.
- Report Out 10 min.
- Close Session



Questions?



Solutions that move you 75

Next Steps

Eileen Goodwin, Facilitator



Solutions that move you

Next Steps

Next CWG meeting:

Wednesday, June 13, 2018 – 4:00-6:00PM, Mexican Heritage Plaza ~ BYOB

- Status Updates
- Phase I Update
- · Phase II Update
- San Jose Diridon Integrated Station Concept Plan
- Transit Oriented Development Strategy & Access Planning Studies Update
- Construction Education & Outreach Plan
- FTA New Starts Program
- VTA's Process for Station Naming
- **Action Items**



Solutions that move you 77