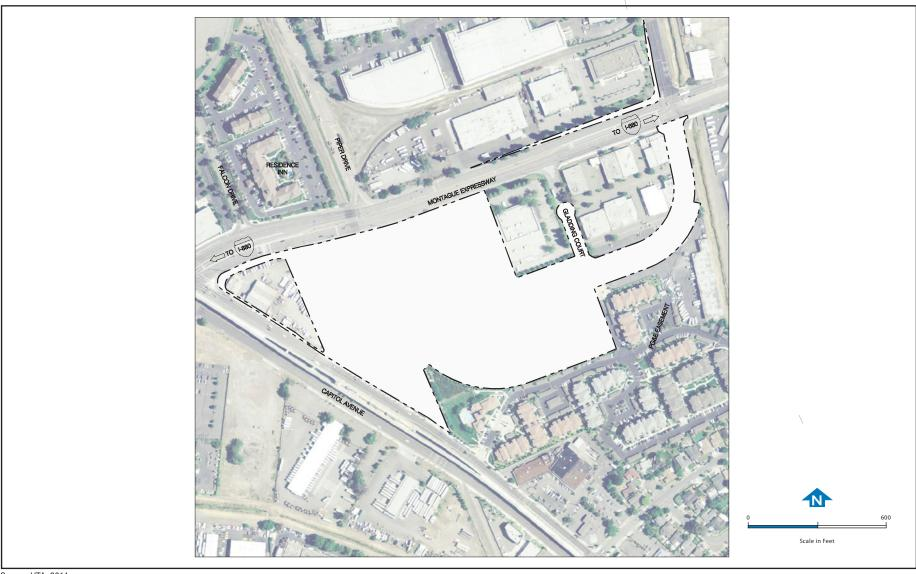
Appendix C
Station Site Plans

## **Appendix C**

## INDEX OF DRAWINGS

FIG NO.	TITLE				
C-1	Milpitas Station Area Conceptual Site Plan Footprint				
C-2	Milpitas Station Conceptual Site Plan				
C-3	Milpitas Station Conceptual Transverse Section A-A Looking North				
C-4	Berryessa Station Conceptual Site Plan Footprint				
C-5	Berryessa Station Conceptual Site Plan				
C-6	Berryessa Station Conceptual Transverse Section A-A Looking South				



Source: VTA, 2011.

Figure C-1: Milpitas Station Area Conceptual Site Plan Footprint

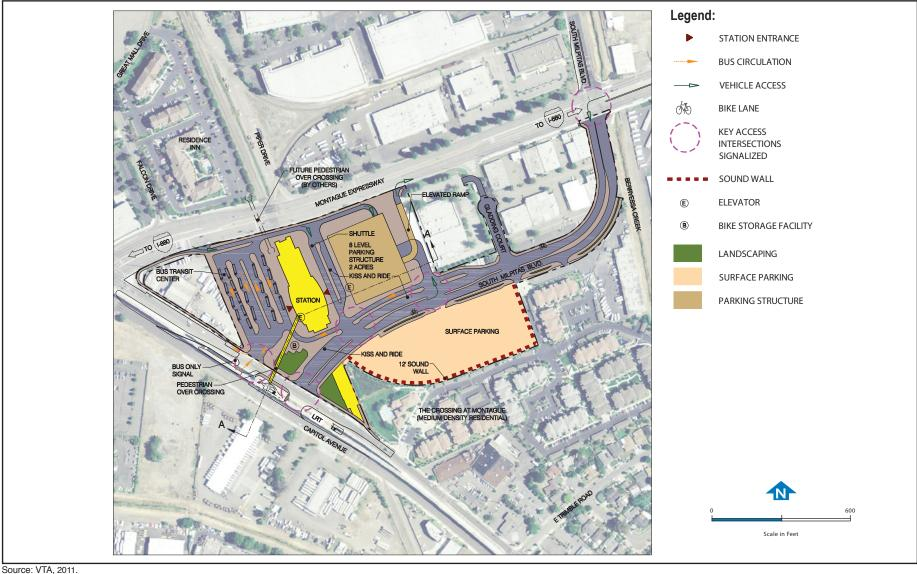
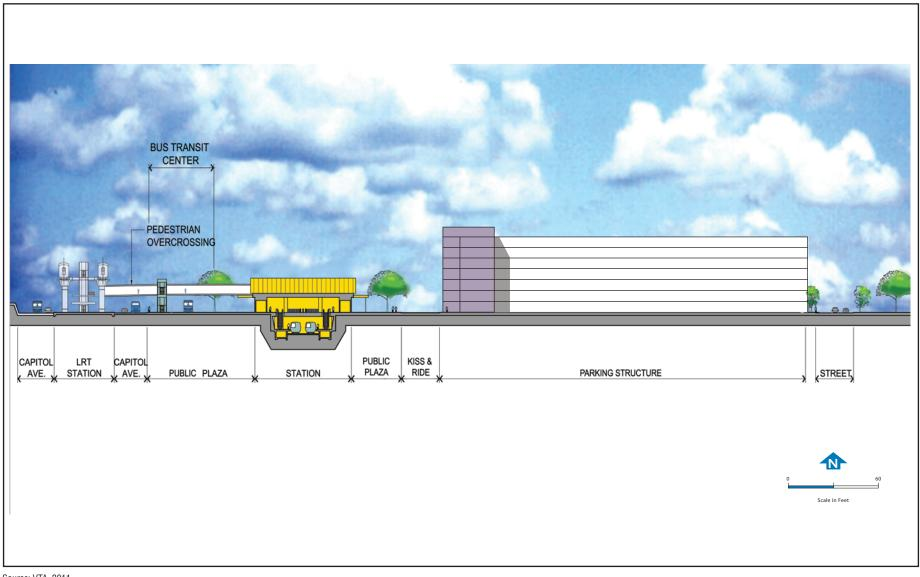


Figure C-2: Milpitas Station Conceptual Site Plan



Source: VTA, 2011.

Figure C-3: Milpitas Station Conceptual Transverse Section A-A Looking North

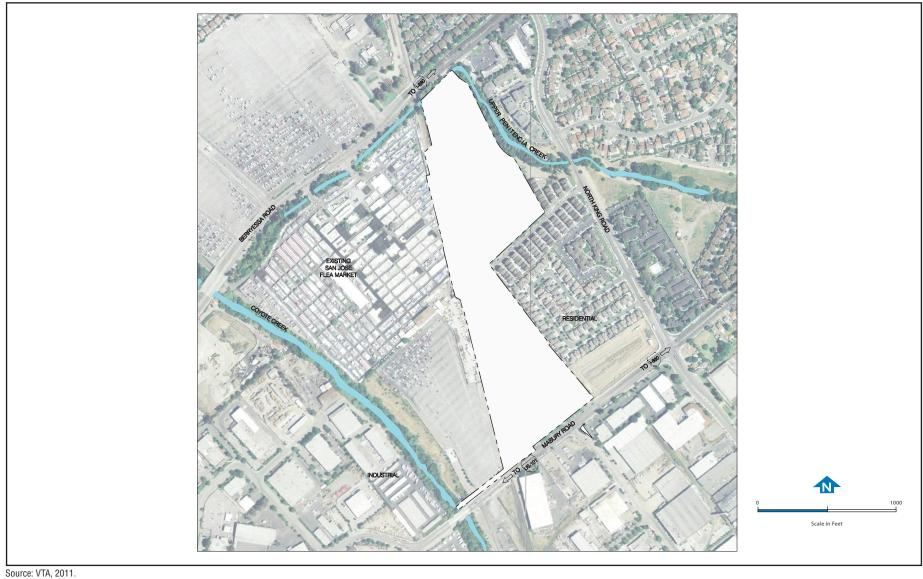


Figure C-4: Berryessa Station Conceptual Site Plan Footprint

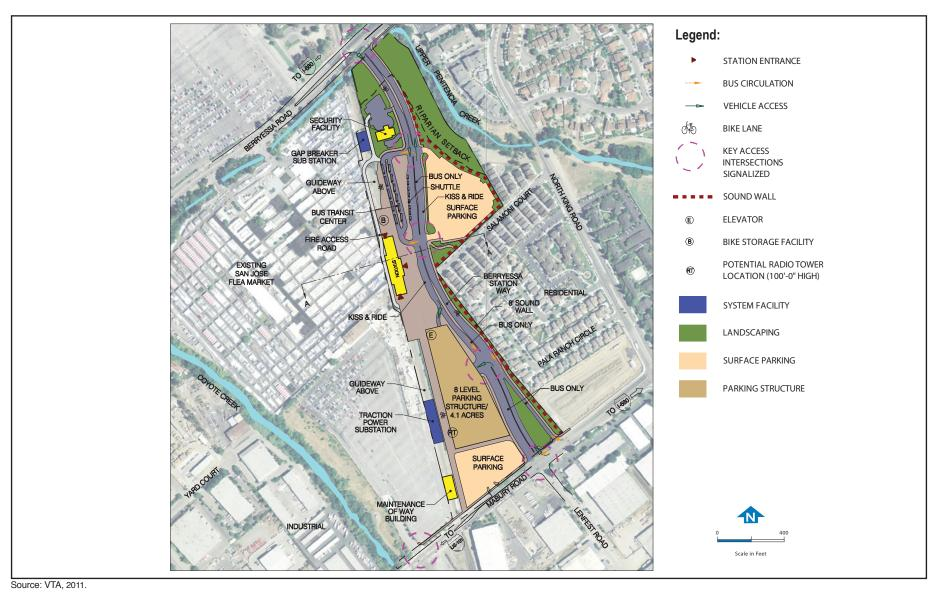
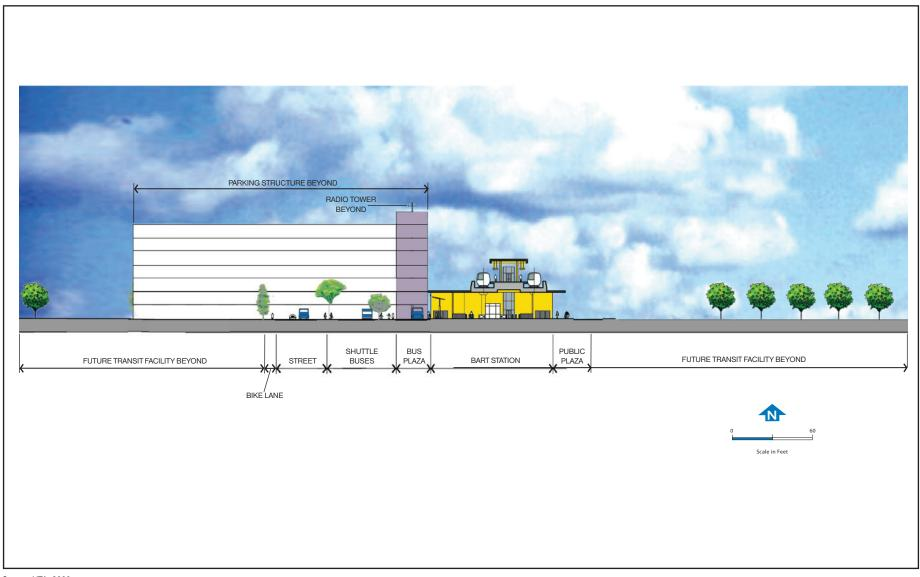


Figure C-5: Berryessa Station Conceptual Site Plan



Source: VTA, 2009.

Figure C-6: Berryessa Station Conceptual Transverse Section A-A Looking South